



T: +61 2 6542 9500 F: +61 2 6542 9599

ABN 32 053 909 470

bengalla.com.au

Bengalla Mine

State Significant Development 5170 Monthly Monitoring Data Summary

July 2024

Operator, for and on behalf of Bengalla Joint Venture, an unincorporated joint venture between: New Hope Bengalla Pty Ltd, Taipower Bengalla Pty Limited.

www.bengalla.com.au





T: +61 2 6542 9500 F: +61 2 6542 9599

ABN 32 053 909 470

bengalla.com.au

CONTENTS

1.	INTRODUCTION	3
2.	AIR QUALITY	. 4
	NOISE	
	BLASTING	

TABLES

Table 1. PM ₁₀ Monitoring Summary	4
Table 2. TSP Monitoring Summary	5
Table 3. Depositional Dust Monitoring Summary	7
Table 4. Noise – Bengalla Only ¹ LAeq (15 minute) Monitoring Summary	
Table 5. Blast Monitoring Summary	10



ABN 32 053 909 470

T: +61 2 6542 9500 F: +61 2 6542 9599

bengalla.com.au

1. INTRODUCTION

BENGALLA

State Significant Development (SSD) 5170 (as modified) requires the Bengalla Mining Company Pty Ltd (BMC) to make a comprehensive summary of the Bengalla Mine (Bengalla) monitoring results, reported in accordance with the specifications in any conditions of SSD-5170 (as modified), or any approved plans and programs, publicly available on its website. This document has been prepared in accordance with the Department of Planning and Environment (DPE) *Web-Based Reporting Guideline* (October 2015) to satisfy the above requirement.

This document provides a summary of environmental monitoring data sampled as prescribed by SSD-5170 (as modified) for July 2024 (Reporting Period). Monitoring data provided is as follows:

- Air quality, particulate matter less than 10 microns (PM₁₀), total suspended particulate (TSP) matter and depositional dust;
- Noise; and
- Blast overpressure and ground vibration.





ABN 32 053 909 470

T: +61 2 6542 9500 F: +61 2 6542 9599

bengalla.com.au

2. AIR QUALITY

The air quality monitoring program at Bengalla is undertaken in accordance with the requirements of SSD-5170 (as modified), EPL 6538 and the Bengalla Air Quality Management Plan (AQMP). Air quality monitoring results relevant to SSD-5170 are summarised in the following sections.

2.1 Particulate Matter less than 10 Microns

To evaluate the performance of Bengalla against the SSD-5170 criterion for particulate matter, BMC operates and maintains two High Volume Air Samplers (HVAS) measuring PM₁₀. The HVAS are run for 24 hours every six days.

PM₁₀ data for the Reporting Period is provided in **Table 1**.

Pollutant:	PM ₁₀
Unit of measure:	Micrograms per cubic metre (µg/m3)
Monitoring location:	See Table 1 and Appendix A.
Monitoring frequency:	24 hours every 6 days
24 Hour Average Criteria:	50 μg/m ³ (Project Alone)
Annual Average Criteria:	25 μg/m³
Sampled:	01/07/2024 - 31/07/2024

Run Date Reading (µg/m3) **Run Date** PM10-1 PM10-3 Racecourse Road **Roxburgh Road** 04/07/2024 10.9 15.4 10/07/2024 4.9 5.3 16/07/2024 7.6 2.7 22/07/2024 8.2 6.8 28/07/2024 7.7 1.9

Table 1. PM₁₀ Monitoring Summary

(Table 1 represents total impact (ie incremental increase in concentration due to the development plus background concentrations due to other sources))





ABN 32 053 909 470

T: +61 2 6542 9500 F: +61 2 6542 9599

bengalla.com.au

2.2 Total Suspended Particle Matter

To evaluate the performance of Bengalla against the SSD-5170 criterion for particulate matter, BMC operates and maintains two HVAS measuring TSP. The HVAS are run for 24 hours every six days.

TSP data for the Reporting Period is provided in Table 2.

Pollutant:	TSP
Unit of measure:	µg/m³
Monitoring location:	See Table 2 and Appendix A.
Monitoring frequency:	24 hours every 6 days
Annual Average Criteria:	90 µg/m³
Sampled:	01/07/2024 - 31/07/2024

Table 2. TSP Monitoring Summary

Run Date	HV02 Racecourse Road	HV03 Logues Lane
04/07/2024	32.4	22.5
10/07/2024	46.1	15.8
16/07/2024	59.2	23.0
22/07/2024	50.4	21.5
28/07/2024	35.1	21.9

(Table 2 represents total impact (ie incremental increase in concentration due to the development plus background concentrations due to other sources))





ABN 32 053 909 470

T: +61 2 6542 9500 F: +61 2 6542 9599

bengalla.com.au

2.3 Depositional Dust

To evaluate the performance of Bengalla against the SSD-5170 criterion for depositional dust, BMC operates and maintains 3 depositional dust gauges surrounding the Bengalla operations.

Depositional dust data for the Reporting Period is provided in Table 3.





ABN 32 053 909 470

T: +61 2 6542 9500 F: +61 2 6542 9599

bengalla.com.au

Pollutant:	Depositional Dust
Unit of measure:	Grams per metre squared per month (g/m²/month)
Monitoring location:	See
J	Table 3 and Appendix A.
Monitoring frequency:	Monthly
Maximum depositional dust increase criteria:	2 g/m ² /month ^(b)
Maximum total depositional dust criteria:	4 g/m²/month ^(a)
Sampled:	27/6/2024 – 29/7/2024

(a) Total impact (ie incremental increase in concentrations due to the development plus background concentrations due to other sources);

(b) Incremental impact (ie incremental increase in concentration due to the development on its own)

Measured Value Sampling point (July 2024) **Sampling Comments** g/m²/month Sample was D06 Logues Lane, Muswellbrook 28.7 contaminated #1 D10 Racecourse Road, Muswellbrook 2.6 Insects Wybong Road, Muswellbrook D26 0.9 Insects D27 **Bengalla Homestead** 3.4 Insects, vegetation D29 Wybond Road 1.0 Insects

Table 3. Depositional Dust Monitoring Summary

(Table 3 represents total impact (ie incremental increase in concentration due to the development plus background concentrations due to other sources))

#1 - Sample deemed contaminated. Sample found to be green and turbid with insoluble solids be above ARA





ABN 32 053 909 470

T: +61 2 6542 9500 F: +61 2 6542 9599

bengalla.com.au

3. NOISE

The noise monitoring program at Bengalla is undertaken in accordance with the requirements of SSD-5170 (as modified), EPL 6538 and the Bengalla Noise Management Plan (NMP).

Compliance attended noise monitoring is undertaken for 15 minutes once per calendar month during the night period (10 pm to 7 am) at three locations representative of the nearest private receivers.

Noise monitoring data for the Reporting Period is provided in Table 4.

Pollutant:	Noise – Bengalla Only
Unit of measure:	L _{Aeq} (15 minute)
Monitoring location:	See
J	Table 4 and Appendix B.
Monitoring frequency:	Monthly
AN01 criteria:	35 dB(A)
AN04 criteria:	35 dB(A)
AN03 criteria:	40 dB(A)
Sampled:	24 July 2024

Table 4. Noise – Bengalla Only¹ LAeq (15 minute) Monitoring Summary

Sampling point		Sample Date	Sample Time	Measured value
AN01	1431 Wybong Road	24/6/2024	01:03 – 01:18	30
AN03	1312 Denman Road	24/6/2024	01:41 – 01:56	37
AN04	Opposite 9 Racecourse Road	24/6/2024	02:17 – 02:32	35

1 LAeq,15minute operational noise levels for Bengalla in the absence of all other noise sources.





ABN 32 053 909 470

T: +61 2 6542 9500 F: +61 2 6542 9599

bengalla.com.au

4. BLASTING

BMC maintains three blast monitors to measure blast overpressure and ground vibration against the SSD-5170 criteria.

The blast overpressure and ground vibration data for the Reporting Period is provided in Table 5.

Pollutant:	Air blast overpressure & ground vibration peak particle velocity		
Unit of measure:	dB (Lin Peak) and millimetres per second (mm/s)		
Monitoring locations:	See Tables 5 and Appendix B.		
Monitoring frequency:	All blasts		
Overpressure criteria:	 a) 115 linear decibels (dB(L)) for more than 5% of the total number of blasts carried out on the premises within the 12 months annual reporting period; and b) 120 dB(L) at any time. 		
Ground vibration criteria:	 a) exceed 5 millimetres/second (mm/s) for more than 5% of the total number of blasts carried out on the premises within the 12 months annual reporting period; and b) 10mm/s at any time. 		
Sampled:	01/07/2024 – 31/07/2024		





ABN 32 053 909 470

T: +61 2 6542 9500 F: +61 2 6542 9599

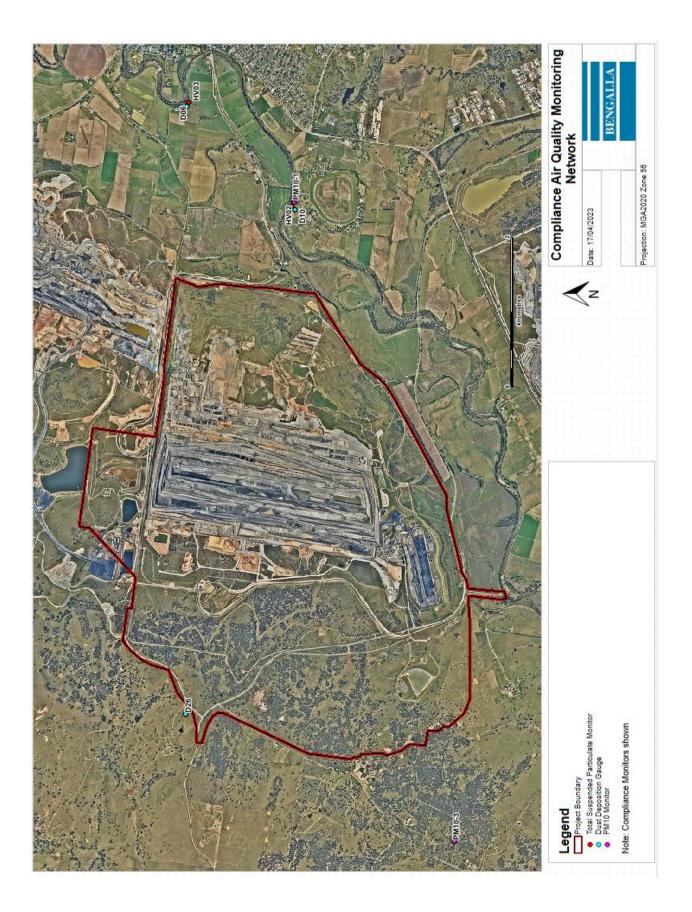
bengalla.com.au

Table 5. Blast Monitoring Summary

Date	Time	Ground Vibration (mm/s)	Overpressure (dBL)
		MRE	MRE
4/07/2024	4:03:53 PM	0.49	107.70
6/07/2024	12:14:34 PM	2.66	105.00
9/07/2024	10:37:39 AM	0.69	103.40
11/07/2024	2:24:39 PM	0.79	97.80
12/07/2024	1:00:57 PM	2.18	99.30
17/07/2024	2:41:00 PM	2.69	97.80
17/07/2024	2:39:28 PM	1.92	102.10
20/07/2024	10:03:08 AM	2.17	109.40
22/07/2024	10:59:18 AM	3.72	100.20
24/07/2024	3:38:09 PM	1.40	100.10
24/07/2024	3:39:32 PM	1.66	93.80
24/07/2024	3:40:11 PM	0.52	104.30
29/07/2024	3:09:33 PM	0.35	100.50
29/07/2024	3:11:57 PM	2.53	101.60

Appendix A

Air Quality Monitoring Network



Appendix B

Noise and Blast Monitoring Locations

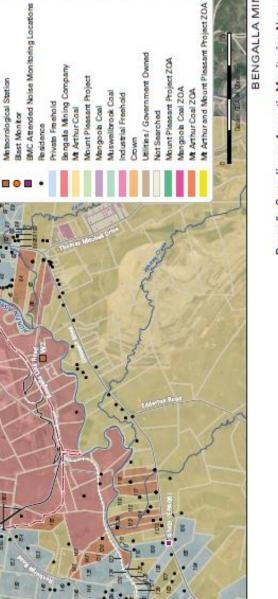
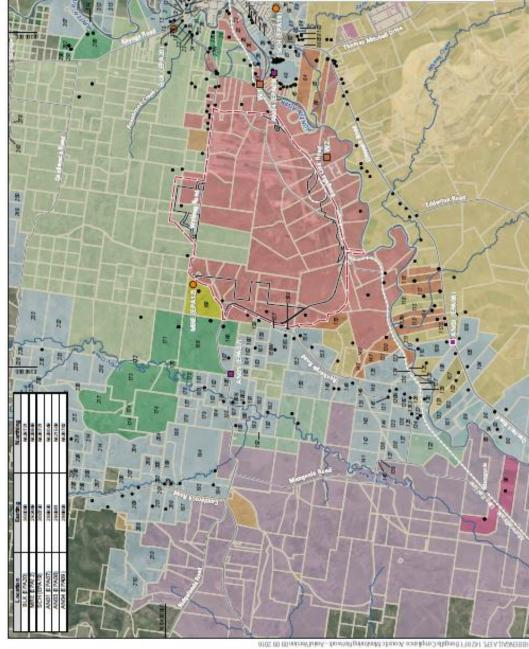


FIGURE 1

Bengalla Compliance Acoustic Monitoring Network

Hansen Bailey

BENGALLA MINE



Meteorological Station Disturbance Boundary

Bast Monitor

Project Boundary

Puegeul